

ORISSA GIS MAP

Click on thumbnails to navigate 

Customize Settings

Print

Change Map Color



set

National Highway




State Highway



Railway



River




Forest



Urban Area



Area Boundries



Text on Map




Hover Color



outline Color

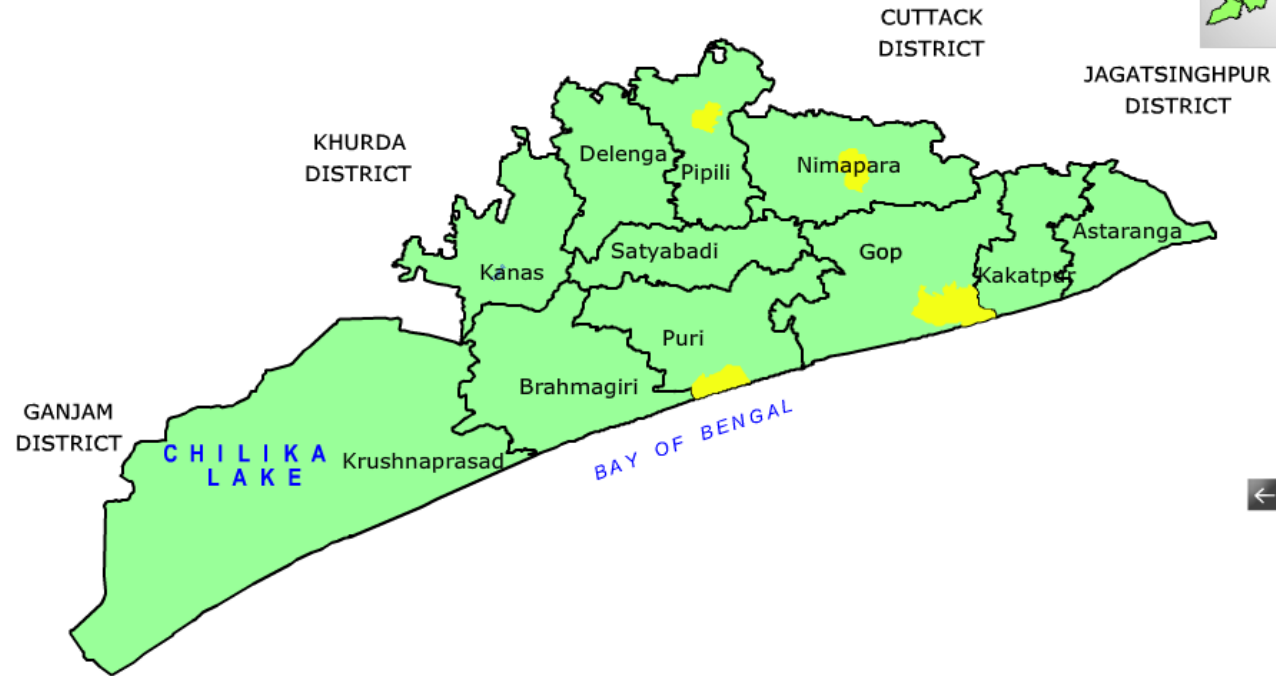


Enable Tooltip



Add Effect

None



Dist: PURI



Co-sponsored by **CSM Technologies**

<http://www.odishapanchayat.gov.in/OrissaGIS/application/default.asp>